

# 9° SESSION UN-GGIM: Americas

# SIRGAS and GRFA WG UN-GGIM: Americas interactions for sustainable geodesy in the Americas

Sonia Costa

Session 5



# SIRGAS - Main objectives /chronology 22 members

Establish a geocentric reference frame as ITRF densification in South America

Connect the existing height systems to the ITRF, and establish a unified height system -IHRF

Establishment of SIRGAS Network and Analysis Centers

GRFA WG –Geodetic Reference Frame for the Americas UN-GGIM:Americas

1993

1995/1997

1998

2000/2001

2008

2019

2020

Geocentric Reference System for South America: SIRGAS95 [54 stations, ITRF94, 1995.4]

Geocentric Reference System for the Americas: SIRGAS2000 [184 stations, ITRF2000, 2000.4] Establish a unified physical reference frame for gravimetry, physical heights, and geoid

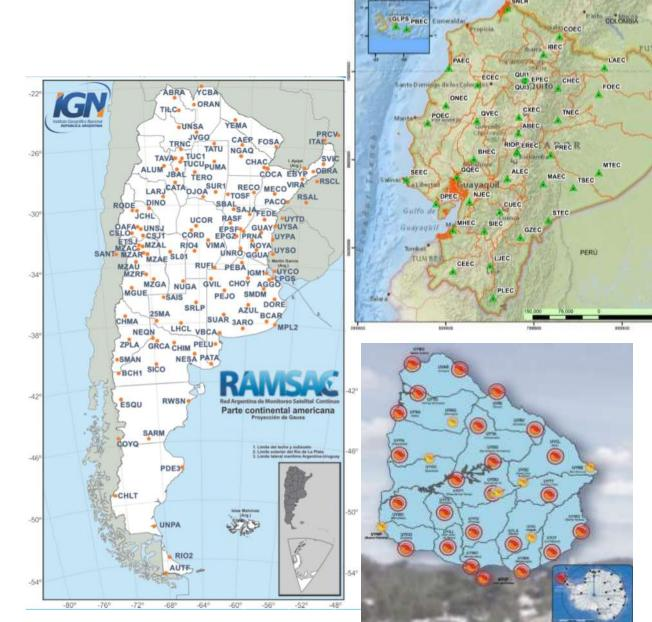
# **GRFA WG ToR (approved sept. 2020)**

#### **General Objectives**

- 1.1.1. To support the Nations of the Americas in response to the United Nations General Assembly
  Resolution entitled "A Global Geodetic Reference Frame for Sustainable Development" (A/RES/69/266)
  under the recommendations of the United Nations Global Geospatial Information Management (UN-GGIM)
  Subcommittee on Geodesy (UN-GGIM SCoG), and the scientific guidelines issued by the International
  Association of Geodesy (IAG and Geocentric Reference System for the Americas (SIRGAS).
- 1.1.2. To coordinate and assist Member States' efforts to ensure the sustainability and enhancement of the GRFA, as a crucial enabler of spatial data interoperability, disaster risk mitigation, and sustainable development.
- 1.1.3. The Working Group will be called the Geodetic Reference Frame for the Americas (GRFA) Working Group of the Regional Committee of United Nations on Global Geospatial Information Management for the Americas (UN-GGIM: Americas) and abbreviated to only GRFA Working Group.

## Geodetic Infrastructure GNSS CORS Networks GNSS Data Centers GNSS Analysis Centers

Argentina	RAMSAC
Bolivia	MARGEN
Brasil	RBMC
Chile	IGS, CSN, CAPES
Colombia	MAGNA-ECO
Costa Rica	RGNA-CR
Ecuador	REGME
México	RGNA
Panamá	Panama-CORS
Perú	REGPMOC
Uruguay	REGNA-ROU



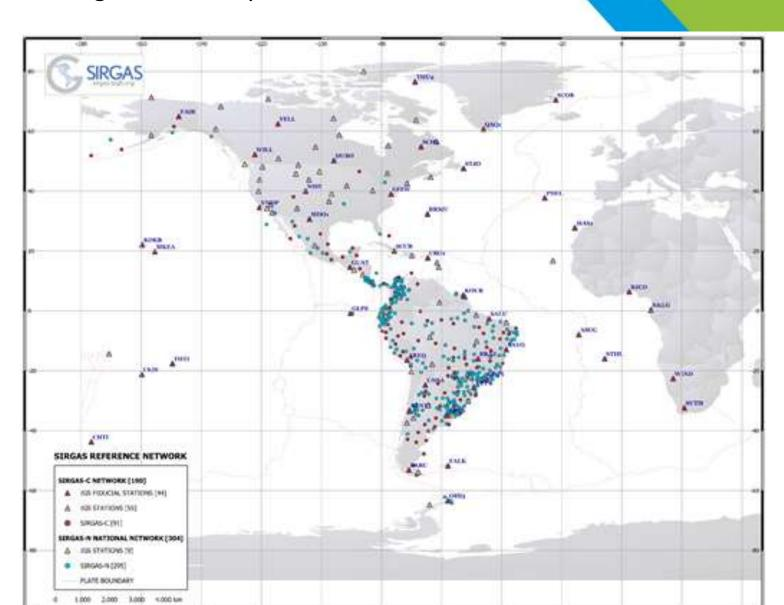
#### SIRGAS Reference Network - Geodetic Infrastructure

To establish a regional densification of the *International Terrestrial Reference Frame - ITRF*Analysis Centers: maintain and to ensure the long-term stability of the SIRGAS reference frame

- GNSS data from 493 Stations
- Analysis
  - Ten GNSS analysis centres
  - Two GNSS combination centres
  - One analysis centre for the Neutral Atmosphere

#### Products

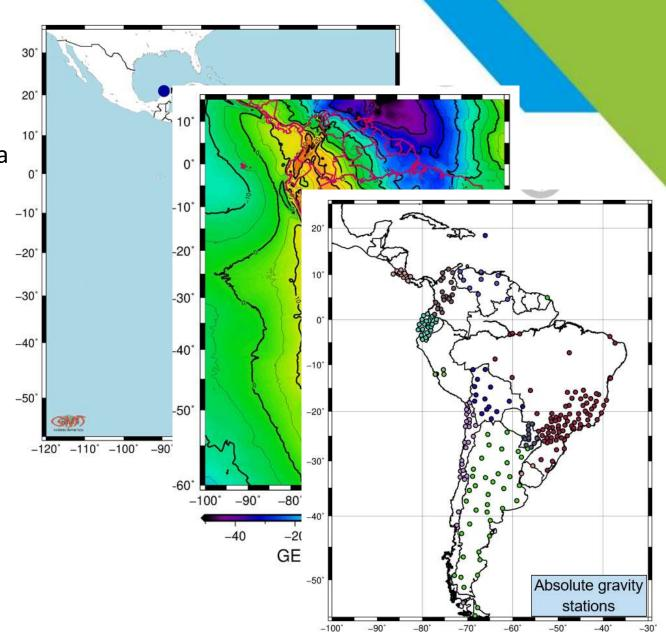
- Combined tropospheric Zenith Path
   Delays (hourly sampling rate)
- Weekly station positions aligned to the IGS reference frame – IGb14
- Cumulative solutions (station velocities, time series, post-seismic functions)
- Velocity models VEMOS



## Geodetic Infrastructure: Physical heights and Geoid modelling

#### Objectives:

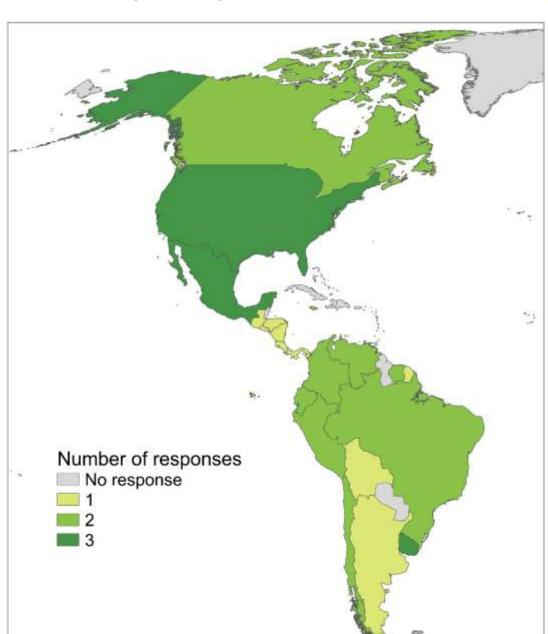
- To provide a reference standard for the precise determination of physical heights establishing a regional densification of *International Height* Reference Frame – IHRF;
- To provide precise regional/national geoid models to support GNSS/levelling applications with high reliability
- To provide a reference standard for terrestrial gravimetry establishing a regional reference network of absolute gravity stations (as a densification of the future International Terrestrial Gravity Reference Frame – ITGRF)



# Online survey about geodetic capacity of each Member State

- Geodetic Capacity Development Survey to assess the competency level of the Member States and their training and education necessities (until august 2022)
- Information about online and real time services, as well as, CORS networks
- Inventory:

https://sirgas.ipgh.org/en/national-densifications/



- Antigua and Barbuda
- Bahamas
- Barbados
- Belize
- Cuba
- Dominica
- Dominican Republic
- Grenada
- Guyana
- Haiti
- Paraguay
- St Lucia
- St. Vincent and the Grenadines
- St. Kitts and Nevis
- Trinidad and Tobago

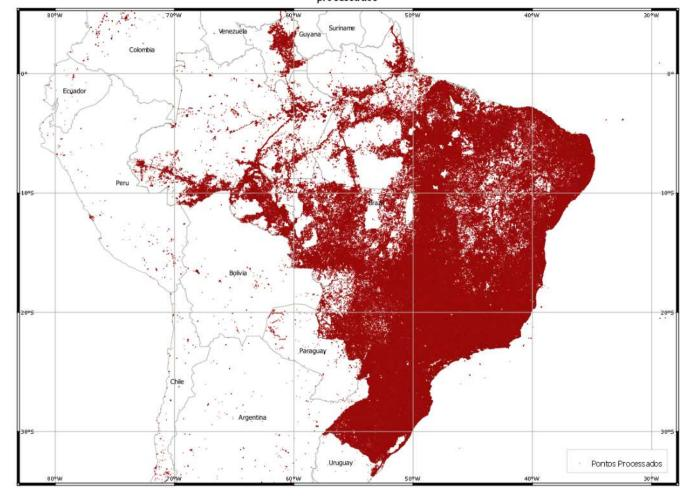
# Free Web Services, online GNSS post-processing Coordinates in the official reference frame



- ✓ PPP-AR (Argentina)https://www.ign.gob.ar/ppp/auth/login
- ✓ IBGE-PPP (Brasil)
  <a href="http://www.ppp.ibge.gov.br/ppp.htm">http://www.ppp.ibge.gov.br/ppp.htm</a>
- ✓ OPUS (Estados Unidos)
  <a href="https://www.ngs.noaa.gov/OPUS/">https://www.ngs.noaa.gov/OPUS/</a>
- ✓ CSRS-PPP (Canadá)

  <a href="https://webapp.geod.nrcan.gc.ca/geod/tools-outils/ppp.php">https://webapp.geod.nrcan.gc.ca/geod/tools-outils/ppp.php</a>

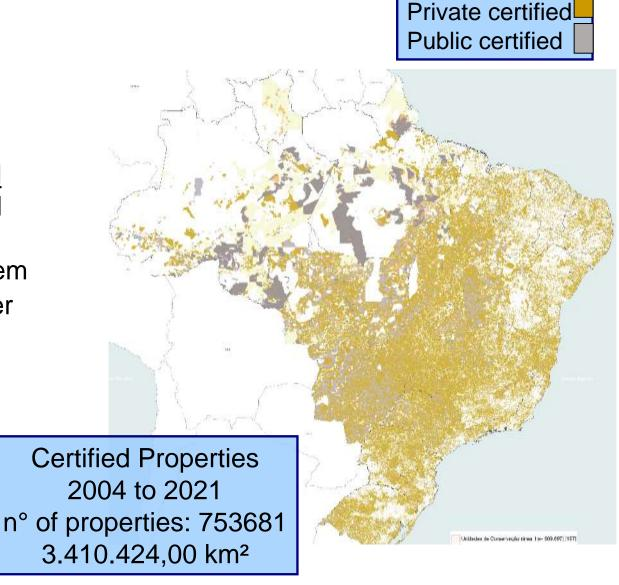
IBGE-PPP: Localização dos pontos processados - Abril de 2009 a Agosto de 2022 - Cerca de 3,5 milhões de pontos processados



# Geospatial information interoperability for the societal benefits Land Reform

# SIGEF - Sistema de Gestão Fundiária (Land Management System)

- **→ Brazilian Territorial Area 8.515.767,049 km²**
- INCRA (Instituto Nacional de Colonização and Reforma Agrária) National Cadastre for Rural Properties
- JIBGE responsibility: Brazilian Geodetic System
- ✓ <u>Law 10267/01</u> Federal law that obly all owner of a rural property provide a georeferenced planta(scretch) when any prodedure related to notariat must be done.
- The georeferencing must be connected to Brazilian Geodetic System.



## Recent training and capacity building

Frequent *on-line* workshops, webinars

- 6 in 2020
- 4 in 2021



Back to face-to-face...



Determination of precise geodetic reference frames using the scientific software for GNSS processing GAMIT-GLOBK, Costa Rica, July 2022

## Today's scenario in the Americas and Caribbean

Technology pushes Geodesy towards "Global Sense!"
Heterogeneous knowledge, experience, resources and infrastructure

#### We need to build on...

- ✓ Policies, Standards and Conventions (laws, normative acts)
- ✓ Capacity building and training under a strong cooperation&collaboration between countries and SIRGAS;
- ✓ Clear and simple communication/outreach about geodesy and the importance of geospatial information interoperability and geodetic infrastructure;
- ✓ Better geodetic infrastructures: Geodetic Observatories, National CORS Networks;
- ✓ Geodetic Data Sharing for reliable models, products and services.

### Acknowledgements

- SIRGAS activities are possible thanks to the active support of colleagues contributing to the working groups, to capacity building activities, operating GNSS stations, operating SIRGAS Analysis Centres;
- The support provided by the International Association of Geodesy (IAG) and the Pan-American Institute for Geography and History (PAIGH) to the geodetic reference activities in the SIRGAS region are highly appreciated by SIRGAS membership;
- To the institutions that work in collaboration with the SIRGAS training, in person and remotely.

More Information at:

https://sirgas.ipgh.org/

**Social Media**: @SirgasAmericas







