





Generating climate change and disasters indicators for policy decision-making in Saint Lucia

16 - 18 Nov 2021





The geospatial dimension of environment, climate change and disaster statistics and indicators

Francisco Javier Jiménez Nava, Senior Expert Consultant

Statistics Division / Climate change and environment statistics unit Economic Commission for Latin America and the Caribbean (ECLAC)





Content



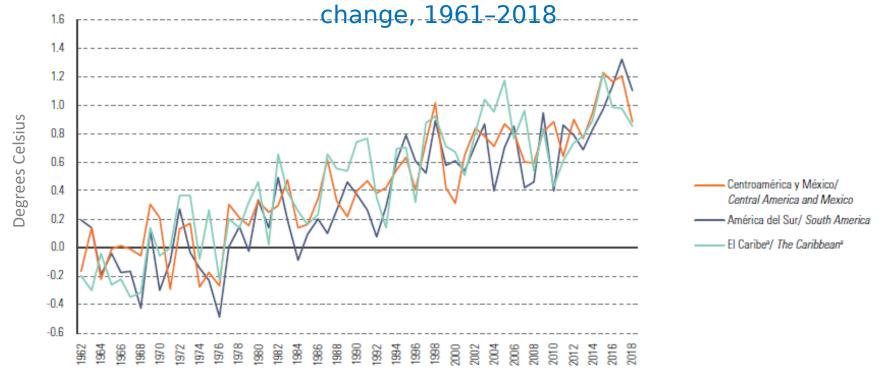
- Introduction
- Geospatial dimension of environment statistics
- Georeferencing
- Data/information sources
- Conclusion

Introduction



Climate change: A permanent concern

Latin America and the Caribbean region is especially vulnerable to climate change due to its geographical and climatic situation, socio-economic and demographic characteristics, and the high sensitivity of its natural assets to climate conditions (ECLAC, 2015). Latin America and the Caribbean: mean annual temperature







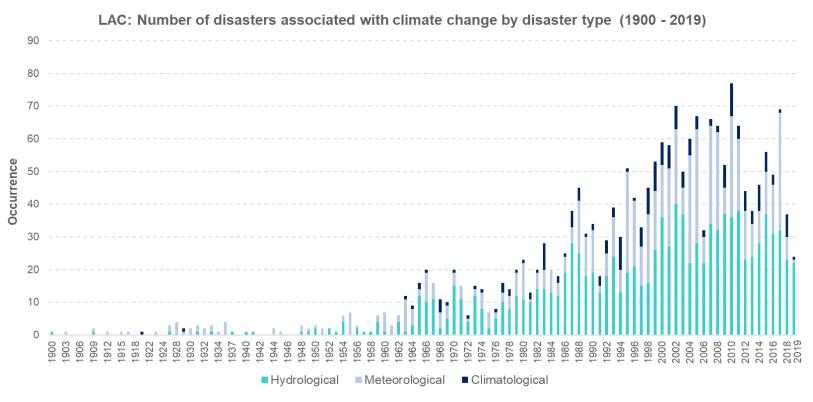


Introduction



Climate change: Impacts and risks

 Evidence of the impacts of climate change in LAC shows that these effects are already significant and, with a high probability, will be more intense in the future (IPCC, 2013).

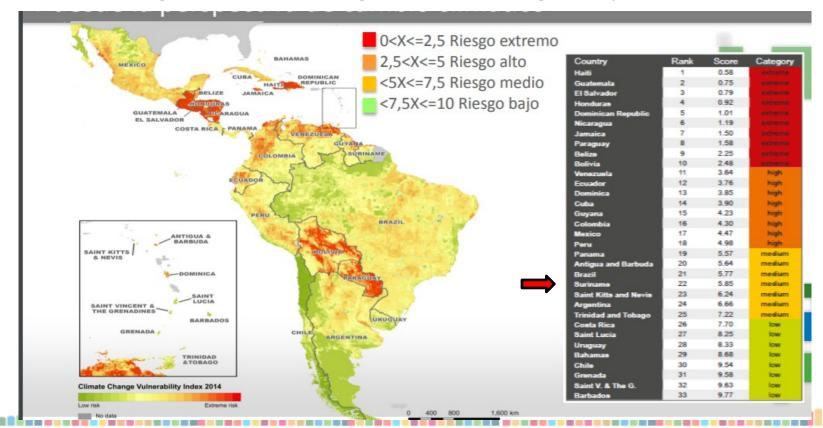


Introduction



Climate Vulnerability index in LAC (CAF, 2014)

- Assesses the vulnerability of human populations to extreme weatherrelated events and changes over the next 30 years.
- Combines the risk of exposure to climate change and extreme events with the human sensitivity to that exposure and the country's ability to adapt to climate change or take advantage of those changes' impacts.



The geospatial dimension of environment statistics



- The phenomena captured through the environment statistics occur or have a footprint on the earth's surface
- Phenomena happen in geographical spaces that do not always coincide with politicaladministrative limits
- They present gradients that go from a planetary scale to a local one



The geospatial dimension of environment statistics



The importance of where

Spatial information allows you to understand better where and what is occurring in your world. It let you study the characteristics of places and the relationships between them.

When looking at a map, we start naturally turning that map into information by analyzing its content —finding patterns, assessing trends, or making decisions. This process is called "spatial analysis."

Using spatial analysis, you can combine information from many independent sources and derive new sets of information. And by employing image analysis, you can detect change over time.



Georeferencing



- Georeferencing is an attribute of the data.
- The integration of databases (layers) in a Geographic Information System (GIS) implies the precise location of the objects / entities

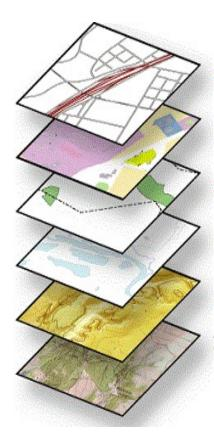


Geographic shapes - lines, points, areas / polygons

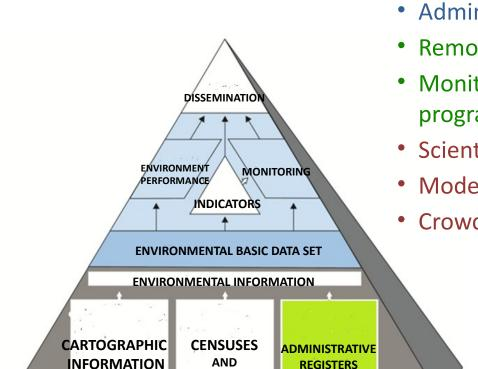
Georeferencing



- The possibility of overlay and correlate different layers of GIS data allows having a geographical position and thematic attributes, spatial relationships with other entities (topology) and temporal patterns.
- ➤ It is also possible to perform calculations, build indicators, analyze distributions, prepare thematic maps, and obtain new variables.







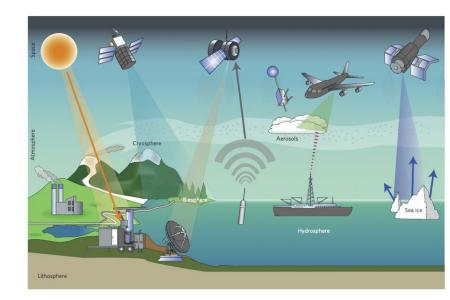
SURVEYS

- Cartography
- Census and surveys
- Administrative records
- Remote sensing
- Monitoring stations and field monitoring programs
- Scientific research
- Modelling and Estimation
- Crowd sourcing

Other sources

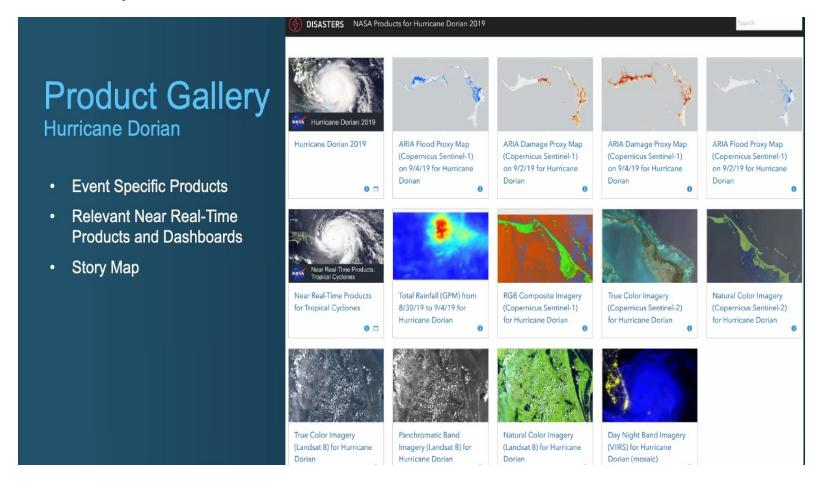


- Remote sensing offers a broad spectrum of geo-referenced environmental data that provides a synoptic view of the different components of the environment.
- Data is obtained in digital format from instruments that measure the electromagnetic response of the different elements over the earth's surface.
- These data are subject to be processed applying classification techniques supported by field validations





NASA products

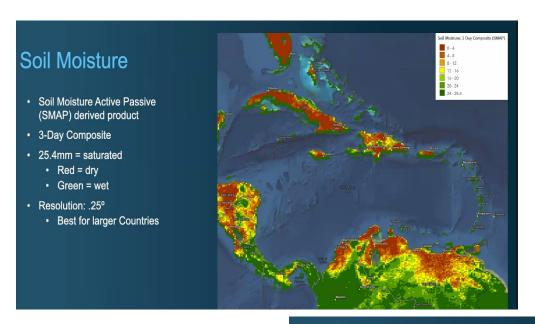





NASA products







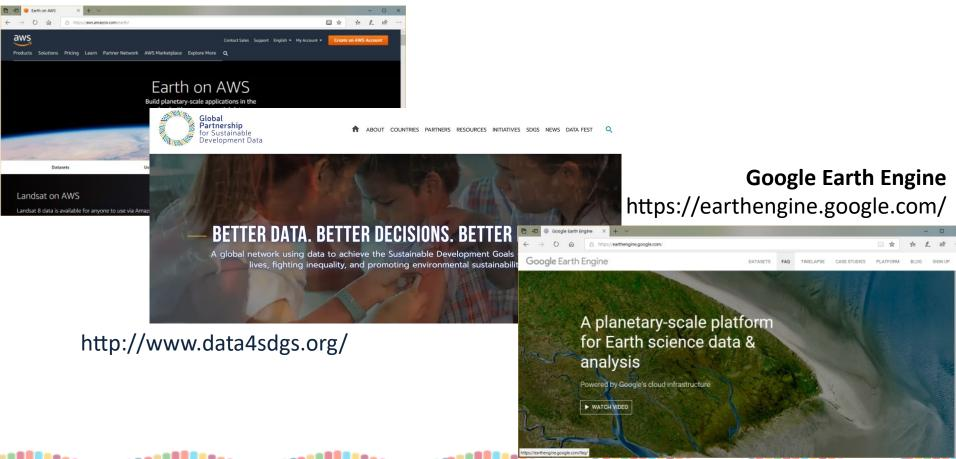




Data availability through other platforms

Amazon Web Services:

https://aws.amazon.com/earth/



Conclusion



The idea that location matters is no longer just the geographer's doctrine; its value has been widely recognized and embraced — Geography matters.

Location intelligence is the ability to analyze and find spatial patterns in data to provide powerful insights for understanding our world and communicating our needs.

This is possible through a combination of local data and advanced geospatial tools, together with training for everyone working on geospatial challenges across the region.



Conclusion



The web is a source of vast amounts of data, and spatial analysis offers the means to transform it into valuable data for decision-making.

As spatial data and analysis value gain popularity, more methods and models emerge to facilitate the analysis.

GIS analysis helps you to make informed decisions, but it doesn't make the decisions for you. Doing that requires your expertise.







National online workshop:

Generating climate change and disasters indicators for policy decision-making in Saint Lucia

16 - 18 Nov 2021



Thank you for your attention!

https://www.cepal.org/en/topics/environmental-statistics



